

REFERENCE LAYERS

- NFHL Data Available
- FIRM Panel Boundary
- LOMR Boundary

SPECIAL FLOOD HAZARD AREAS

- 1% Annual Chance Flood Hazard
Zone A, AE, A99, A O, AH, AR, V, VE
- Regulatory Floodway

OTHER AREAS OF FLOOD HAZARD

- 0.2% Annual Chance Flood Hazard
Zone X
- Future Conditions 1% Annual Chance Flood Hazard
Zone X
- Area with Reduced Flood Risk due to Levee
Zone X
- Areas Outside the 0.2% Annual Chance Floodplain
Zone X
- Areas of Undetermined Flood Hazard
Zone D

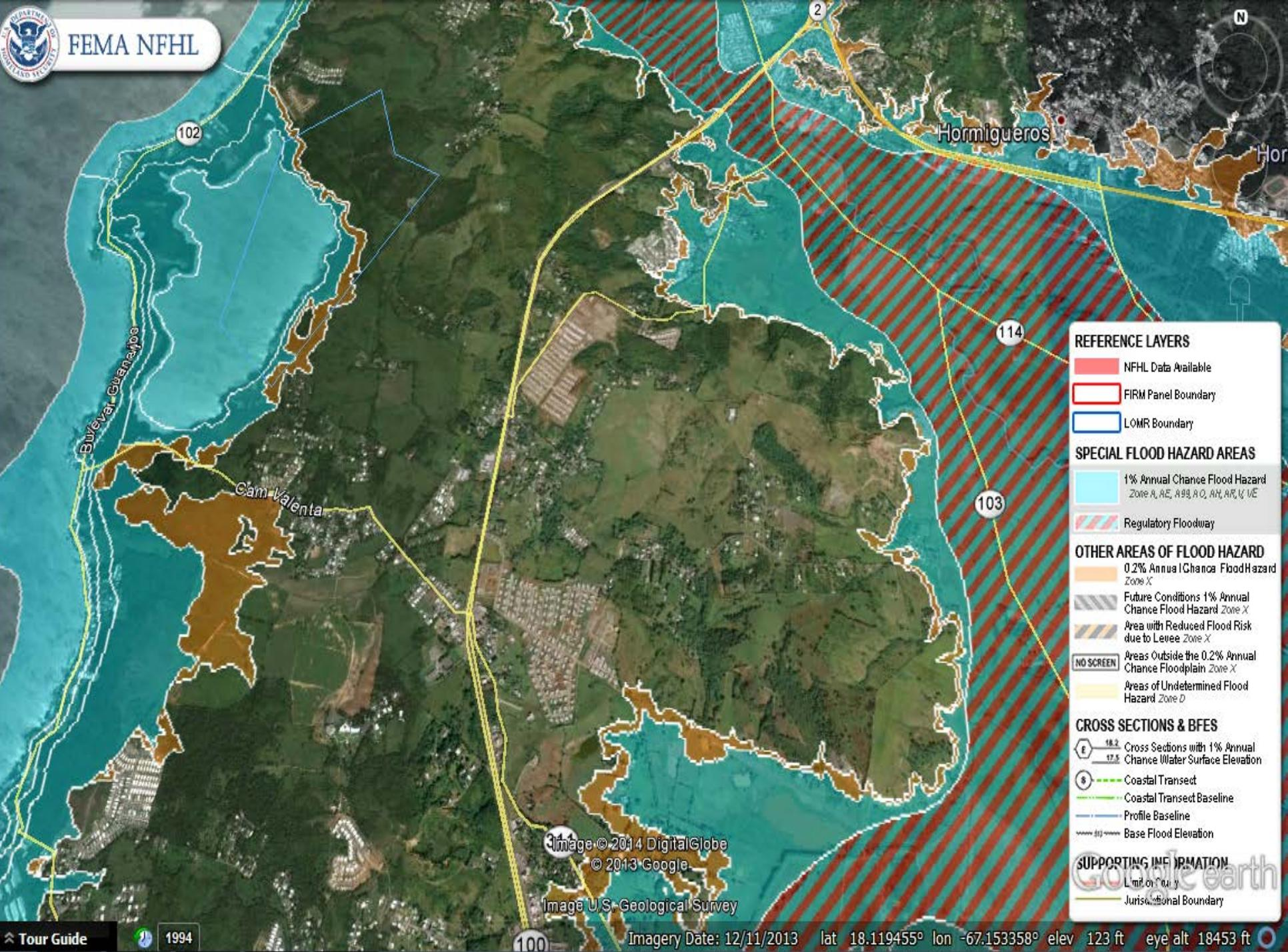
CROSS SECTIONS & BFES

- Cross Sections with 1% Annual Chance Water Surface Elevation
- Coastal Transect
- Coastal Transect Baseline
- Profile Baseline
- Base Flood Elevation

SUPPORTING INFORMATION

- Limit of County
- Jurisdictional Boundary

Image © 2014 DigitalGlobe
© 2013 Google
Image U.S. Geological Survey



REFERENCE LAYERS

- NFHL Data Available
- FIRM Panel Boundary
- LOMR Boundary

SPECIAL FLOOD HAZARD AREAS

- 1% Annual Chance Flood Hazard Zone A, AE, A99, A O, AH, AR, V, VE
- Regulatory Floodway

OTHER AREAS OF FLOOD HAZARD

- 0.2% Annual Chance Flood Hazard Zone X
- Future Conditions 1% Annual Chance Flood Hazard Zone X
- Area with Reduced Flood Risk due to Levee Zone X
- Areas Outside the 0.2% Annual Chance Floodplain Zone X
- Areas of Undetermined Flood Hazard Zone D

CROSS SECTIONS & BFES

- Cross Sections with 1% Annual Chance Water Surface Elevation
- Coastal Transect
- Coastal Transect Baseline
- Profile Baseline
- Base Flood Elevation

SUPPORTING INFORMATION

- Limit of Study
- Jurisdictional Boundary

Image © 2014 DigitalGlobe © 2013 Google Image U.S. Geological Survey



REFERENCE LAYERS

- NFHL Data Available
- FIRM Panel Boundary
- LOMR Boundary

SPECIAL FLOOD HAZARD AREAS

- 1% Annual Chance Flood Hazard Zone A, AE, A99, A O, AH, AR, V, VE
- Regulatory Floodway

OTHER AREAS OF FLOOD HAZARD

- 0.2% Annual Chance Flood Hazard Zone X
- Future Conditions 1% Annual Chance Flood Hazard Zone X
- Area with Reduced Flood Risk due to Levee Zone X
- NO SCREEN
- Areas Outside the 0.2% Annual Chance Floodplain Zone X
- Areas of Undetermined Flood Hazard Zone D

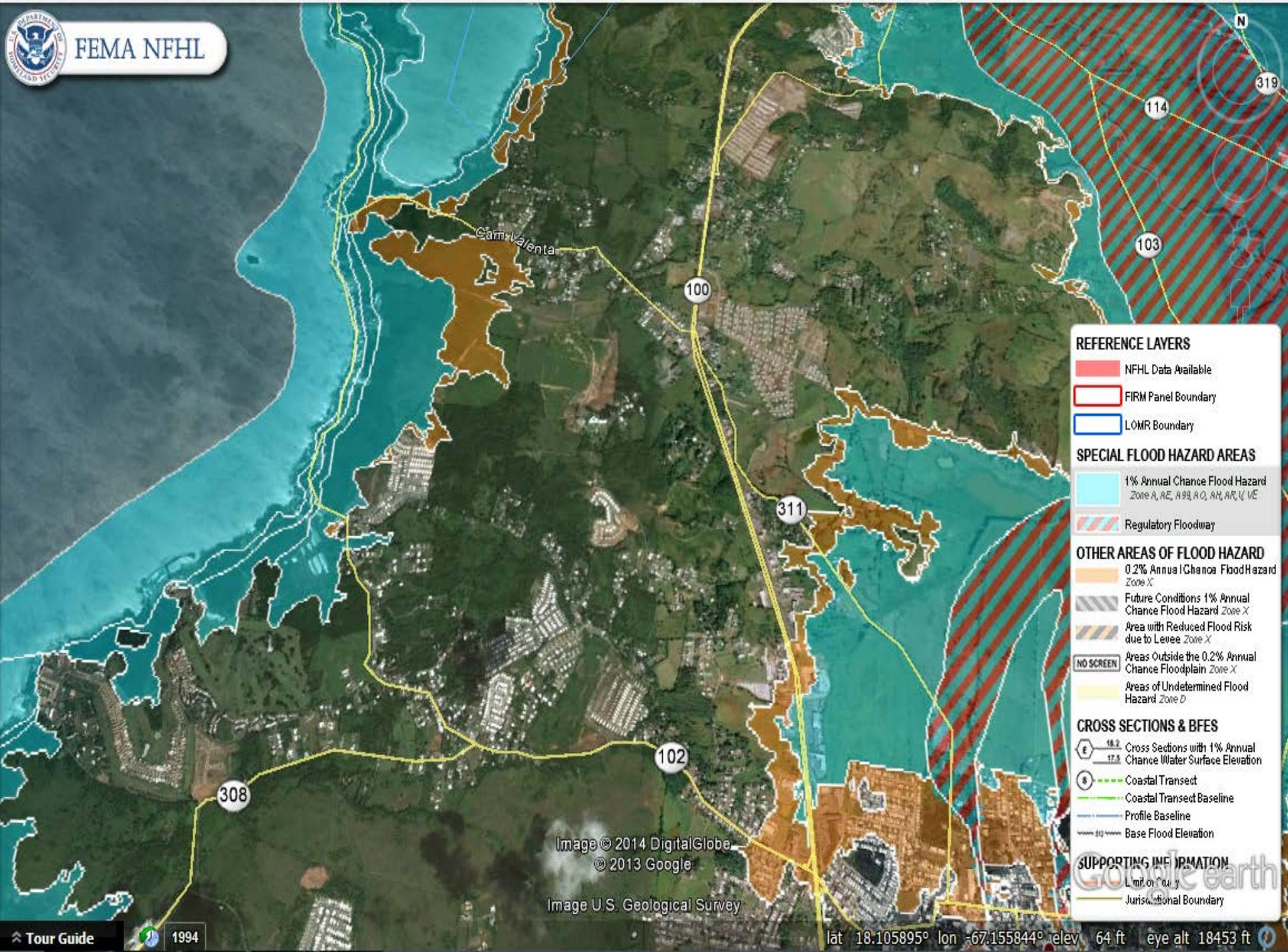
CROSS SECTIONS & BFES

- 16.2
17.5
Cross Sections with 1% Annual Chance Water Surface Elevation
- Coastal Transect
- Coastal Transect Baseline
- Profile Baseline
- Base Flood Elevation

SUPPORTING INFORMATION

- Local County
- Jurisdictional Boundary

Image © 2014 DigitalGlobe
 © 2013 Google
 Image U.S. Geological Survey



REFERENCE LAYERS

- NFHL Data Available
- FIRM Panel Boundary
- LOMR Boundary

SPECIAL FLOOD HAZARD AREAS

- 1% Annual Chance Flood Hazard
Zone A, AE, A99, A0, AH, AR, V, VE
- Regulatory Floodway

OTHER AREAS OF FLOOD HAZARD

- 0.2% Annual Chance Flood Hazard
Zone X
- Future Conditions 1% Annual Chance Flood Hazard
Zone X
- Area with Reduced Flood Risk due to Levee
Zone X
- NO SCREEN
Areas Outside the 0.2% Annual Chance Floodplain
Zone X
- Areas of Undetermined Flood Hazard
Zone D

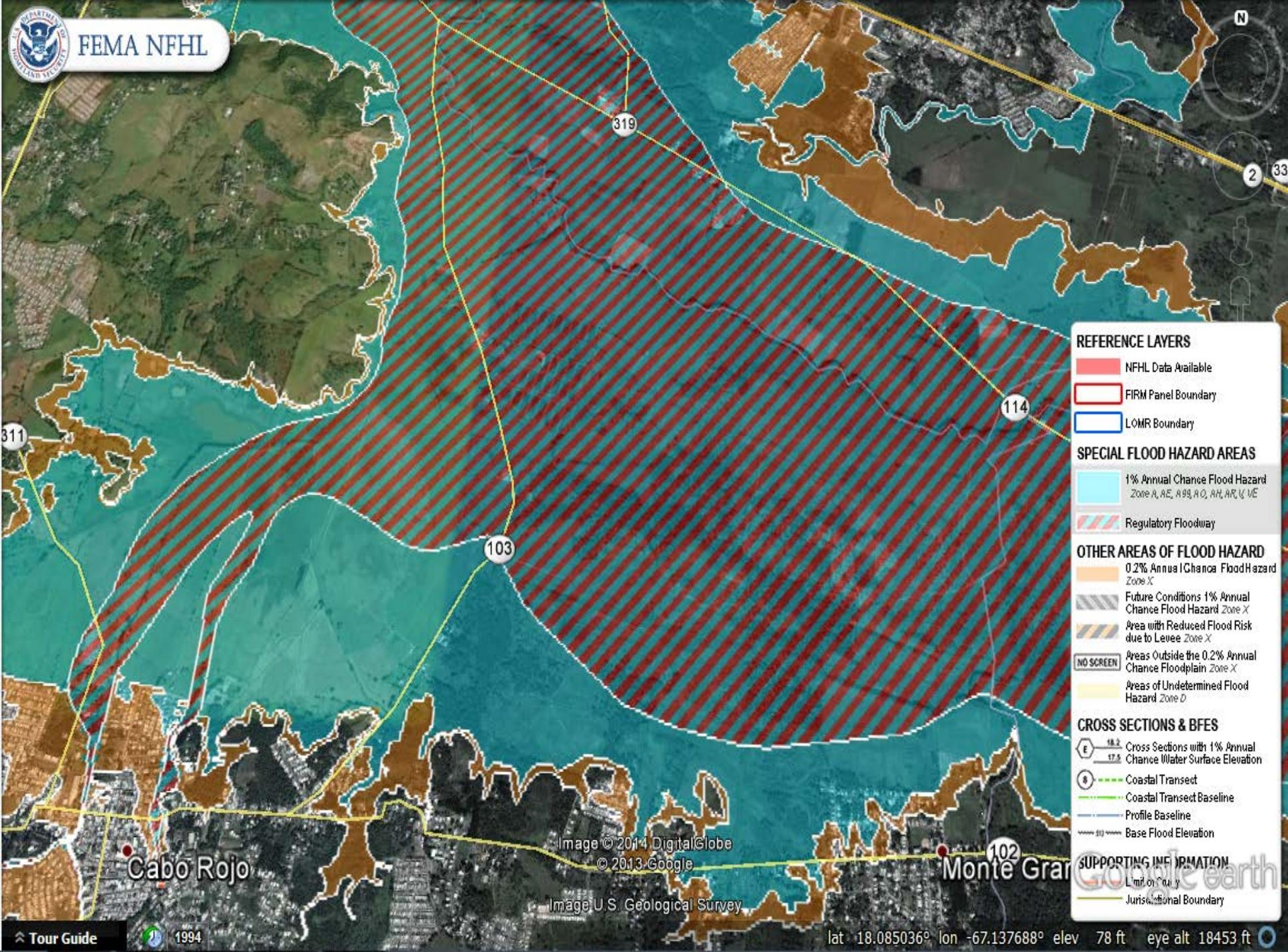
CROSS SECTIONS & BFES

- 16.2
17.8
Cross Sections with 1% Annual Chance Water Surface Elevation
- Coastal Transect
- Coastal Transect Baseline
- Profile Baseline
- Base Flood Elevation

SUPPORTING INFORMATION

- Limit of Study
- Jurisdictional Boundary

Image © 2014 DigitalGlobe
© 2013 Google
Image U.S. Geological Survey



REFERENCE LAYERS

- NFHL Data Available
- FIRM Panel Boundary
- LOMR Boundary

SPECIAL FLOOD HAZARD AREAS

- 1% Annual Chance Flood Hazard
Zone A, A.E, A99, A.O, AH, AR, V, VE
- Regulatory Floodway

OTHER AREAS OF FLOOD HAZARD

- 0.2% Annual Chance Flood Hazard
Zone X
- Future Conditions 1% Annual Chance Flood Hazard
Zone X
- Area with Reduced Flood Risk due to Levee
Zone X
- NO SCREEN
Areas Outside the 0.2% Annual Chance Floodplain
Zone X
- Areas of Undetermined Flood Hazard
Zone D

CROSS SECTIONS & BFES

- 18.5
17.5
Cross Sections with 1% Annual Chance Water Surface Elevation
- Coastal Transect
- Coastal Transect Baseline
- Profile Baseline
- Base Flood Elevation

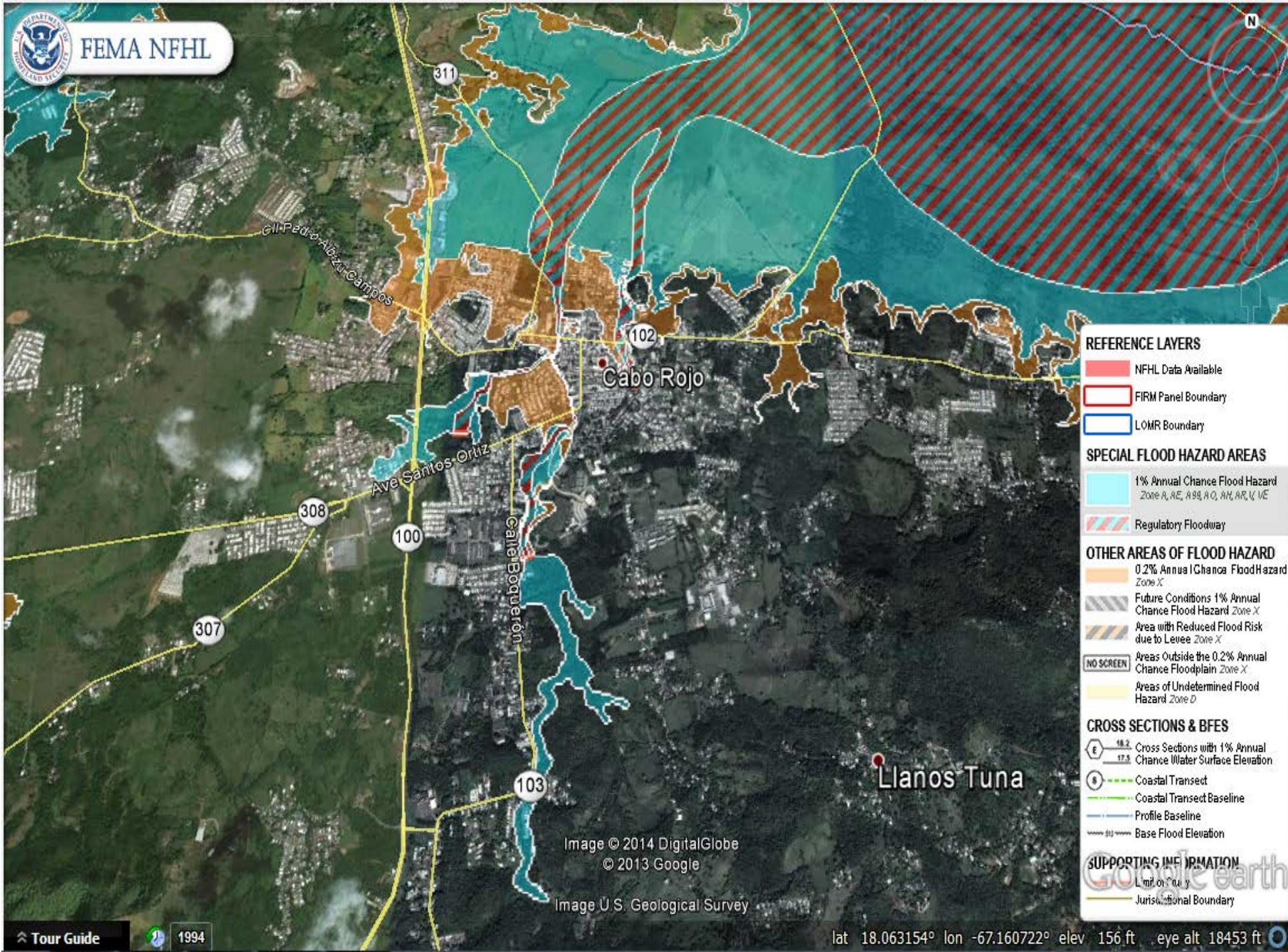
SUPPORTING INFORMATION

- Limit of Study
- Jurisdictional Boundary

Cabo Rojo

Monte Gran

Image © 2014 DigitalGlobe
© 2013 Google
Image U.S. Geological Survey



REFERENCE LAYERS

-  NFHL Data Available
-  FIRM Panel Boundary
-  LOMR Boundary

SPECIAL FLOOD HAZARD AREAS

-  1% Annual Chance Flood Hazard
Zone A, AE, A99, A O, AH, AR, V, VE
-  Regulatory Floodway

OTHER AREAS OF FLOOD HAZARD

-  0.2% Annual Chance Flood Hazard
Zone X
-  Future Conditions 1% Annual
Chance Flood Hazard Zone X
-  Area with Reduced Flood Risk
due to Levee Zone X
-  Areas Outside the 0.2% Annual
Chance Floodplain Zone X
-  Areas of Undetermined Flood
Hazard Zone D

CROSS SECTIONS & BFES

-  18.2
17.5 Cross Sections with 1% Annual
Chance Water Surface Elevation
-  Coastal Transect
-  Coastal Transect Baseline
-  Profile Baseline
-  Base Flood Elevation

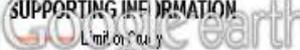
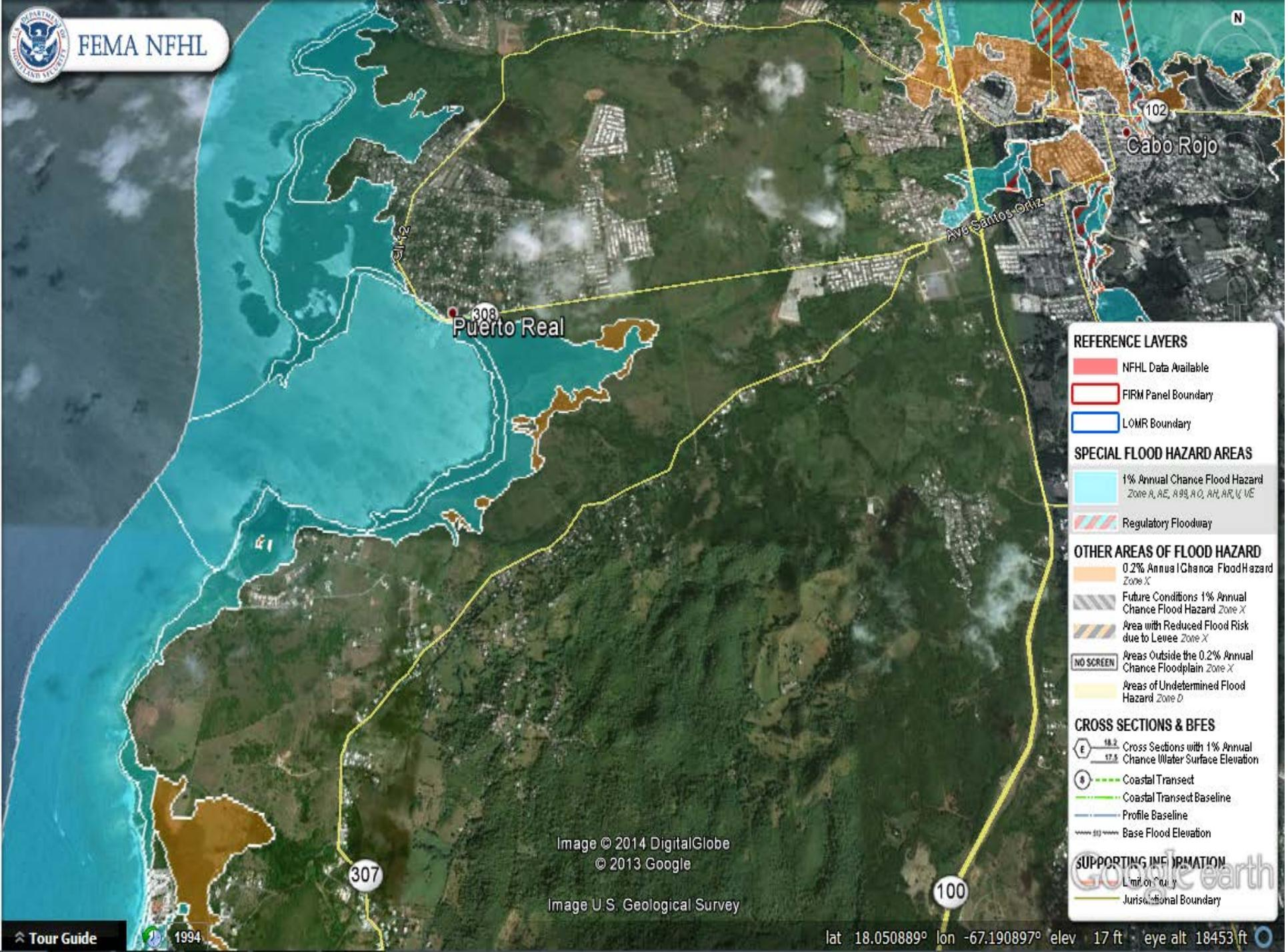
SUPPORTING INFORMATION

 Limit of County
 Jurisdictional Boundary

Image © 2014 DigitalGlobe
 © 2013 Google
 Image U.S. Geological Survey



REFERENCE LAYERS

- NFHL Data Available
- FIRM Panel Boundary
- LOMR Boundary

SPECIAL FLOOD HAZARD AREAS

- 1% Annual Chance Flood Hazard
Zone A, AE, A99, A0, AH, AR, V, VE
- Regulatory Floodway

OTHER AREAS OF FLOOD HAZARD

- 0.2% Annual Chance Flood Hazard
Zone X
- Future Conditions 1% Annual Chance Flood Hazard
Zone X
- Area with Reduced Flood Risk due to Levee
Zone X
- Areas Outside the 0.2% Annual Chance Floodplain
Zone X
- Areas of Undetermined Flood Hazard
Zone D

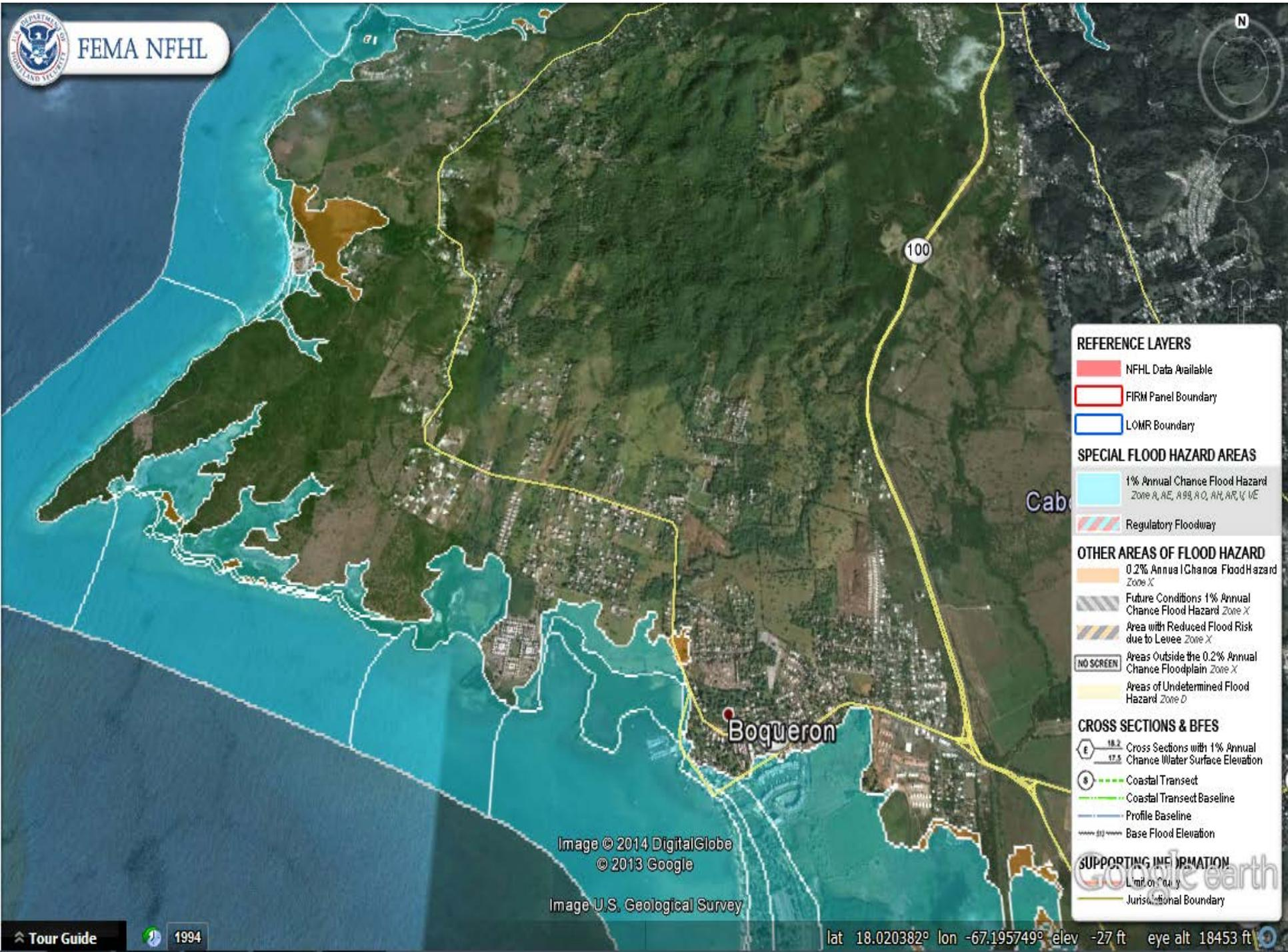
CROSS SECTIONS & BFEs

- Cross Sections with 1% Annual Chance Water Surface Elevation
- Coastal Transect
- Coastal Transect Baseline
- Profile Baseline
- Base Flood Elevation

SUPPORTING INFORMATION

- Limit of Study
- Jurisdictional Boundary

Image © 2014 DigitalGlobe
© 2013 Google
Image U.S. Geological Survey



REFERENCE LAYERS

- NFHL Data Available
- FIRM Panel Boundary
- LOMR Boundary

SPECIAL FLOOD HAZARD AREAS

- 1% Annual Chance Flood Hazard
Zone A, AE, A99, A O, AH, AR, V, VE
- Regulatory Floodway

OTHER AREAS OF FLOOD HAZARD

- 0.2% Annual Chance Flood Hazard
Zone X
- Future Conditions 1% Annual Chance Flood Hazard
Zone X
- Area with Reduced Flood Risk due to Levee
Zone X
- NO SCREEN Areas Outside the 0.2% Annual Chance Floodplain
Zone X
- Areas of Undetermined Flood Hazard
Zone D

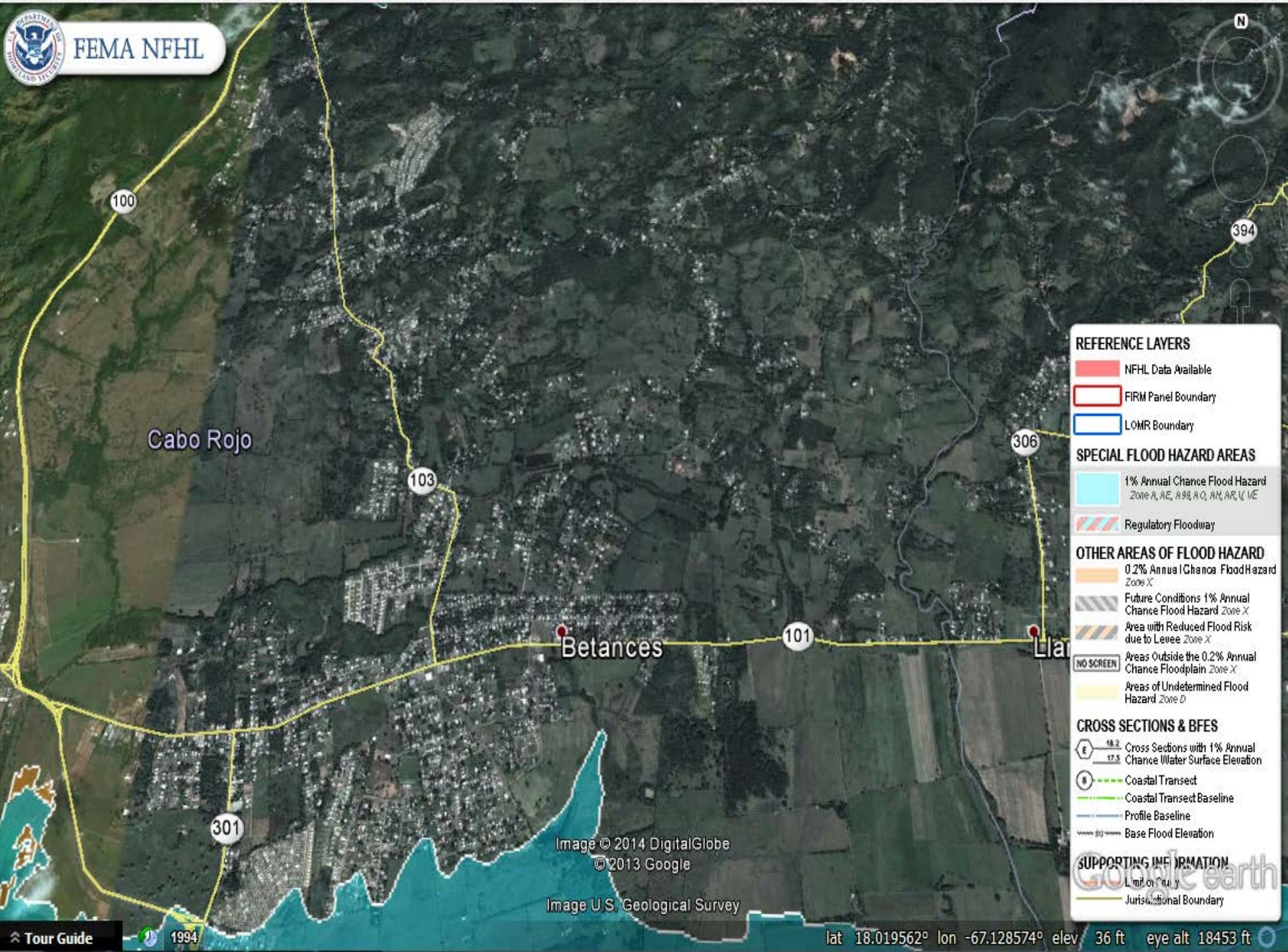
CROSS SECTIONS & BFES

- 18.2 Cross Sections with 1% Annual Chance Water Surface Elevation
- 17.5 Coastal Transect
- Coastal Transect Baseline
- Profile Baseline
- Base Flood Elevation

SUPPORTING INFORMATION

- Limit of Study
- Jurisdictional Boundary

Image © 2014 DigitalGlobe
 © 2013 Google
 Image U.S. Geological Survey



REFERENCE LAYERS

- NFHL Data Available
- FIRM Panel Boundary
- LOMR Boundary

SPECIAL FLOOD HAZARD AREAS

- 1% Annual Chance Flood Hazard
Zone A, AE, A99, AO, AH, AR, V, VE
- Regulatory Floodway

OTHER AREAS OF FLOOD HAZARD

- 0.2% Annual Chance Flood Hazard
Zone X
- Future Conditions 1% Annual Chance Flood Hazard
Zone X
- Area with Reduced Flood Risk due to Levee
Zone X
- NO SCREEN
- Areas Outside the 0.2% Annual Chance Floodplain
Zone X
- Areas of Undetermined Flood Hazard
Zone D

CROSS SECTIONS & BFES

- 18.2
17.5
E Cross Sections with 1% Annual Chance Water Surface Elevation
- S Coastal Transect
- Coastal Transect Baseline
- Profile Baseline
- Base Flood Elevation

SUPPORTING INFORMATION

- Limit of County
- Jurisdictional Boundary

Cabo Rojo

Betances

Lila

Image © 2014 DigitalGlobe
© 2013 Google
Image U.S. Geological Survey

Boqueron

Betances

Llanos

101
100

301

303

Image © 2014 DigitalGlobe
© 2013 Google

Image U.S. Geological Survey

REFERENCE LAYERS

-  NFHL Data Available
-  FIRM Panel Boundary
-  LOMR Boundary

SPECIAL FLOOD HAZARD AREAS

-  1% Annual Chance Flood Hazard
Zone A, AE, A99, A0, AH, AR, V, VE
-  Regulatory Floodway

OTHER AREAS OF FLOOD HAZARD

-  0.2% Annual Chance Flood Hazard
Zone X
-  Future Conditions 1% Annual Chance Flood Hazard
Zone X
-  Area with Reduced Flood Risk due to Levee
Zone X
-  Areas Outside the 0.2% Annual Chance Floodplain
Zone X
-  Areas of Undetermined Flood Hazard
Zone D

CROSS SECTIONS & BFES

-  18.2
17.5 Cross Sections with 1% Annual Chance Water Surface Elevation
-  Coastal Transect
-  Coastal Transect Baseline
-  Profile Baseline
-  Base Flood Elevation

SUPPORTING INFORMATION

-  Jurisdictional Boundary





301

303

N

REFERENCE LAYERS

- NFHL Data Available
- FIRM Panel Boundary
- LOMR Boundary

SPECIAL FLOOD HAZARD AREAS

- 1% Annual Chance Flood Hazard
Zone A, AE, A99, A O, AH, AR, V, VE
- Regulatory Floodway

OTHER AREAS OF FLOOD HAZARD

- 0.2% Annual Chance Flood Hazard
Zone X
- Future Conditions 1% Annual
Chance Flood Hazard Zone X
- Area with Reduced Flood Risk
due to Levee Zone X
- Areas Outside the 0.2% Annual
Chance Floodplain Zone X
- Areas of Undetermined Flood
Hazard Zone D

CROSS SECTIONS & BFES

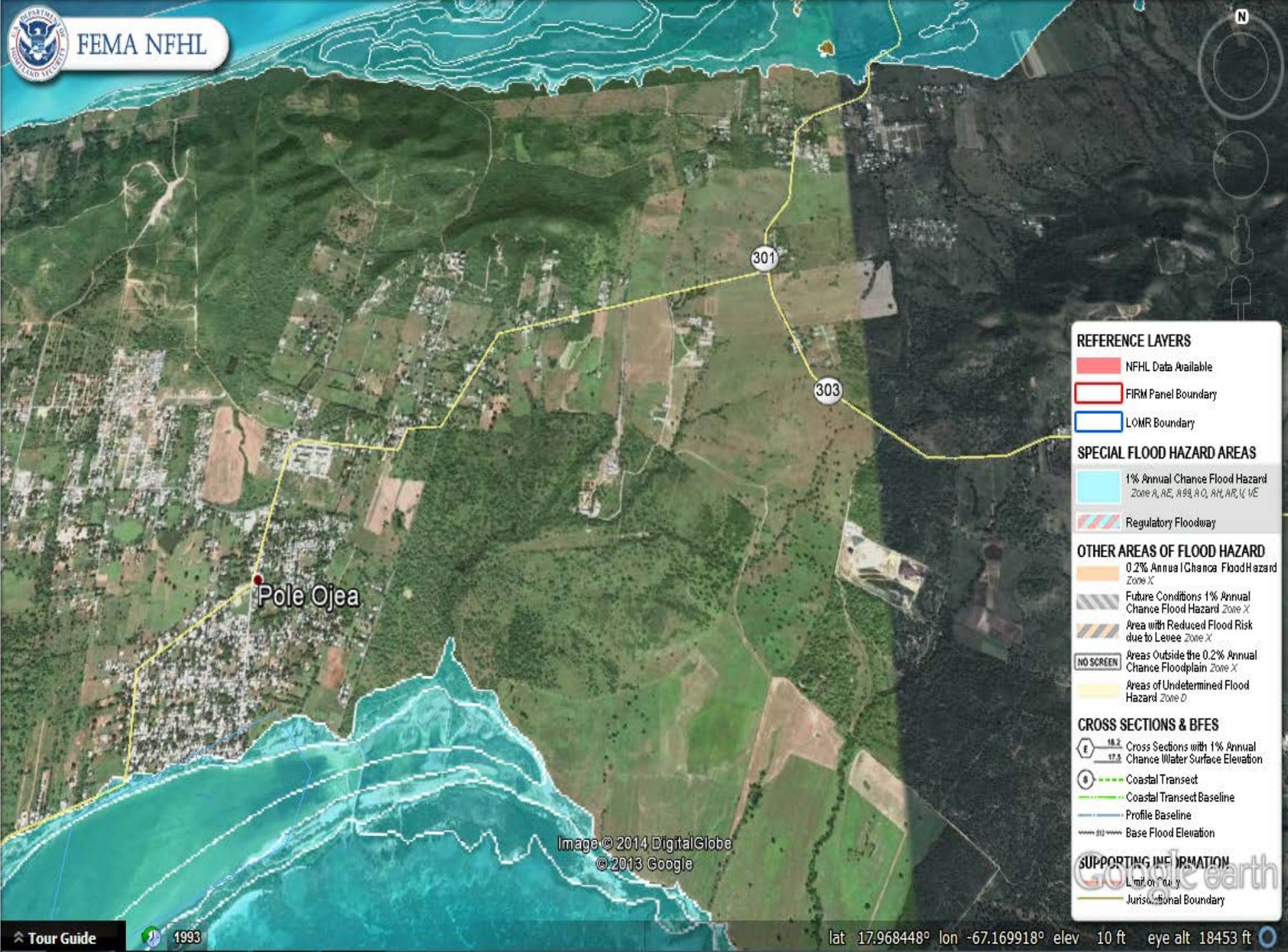
- Cross Sections with 1% Annual
Chance Water Surface Elevation
- Coastal Transect
- Coastal Transect Baseline
- Profile Baseline
- Base Flood Elevation

SUPPORTING INFORMATION

- Limit of County
- Jurisdictional Boundary

Image © 2014 DigitalGlobe
© 2013 Google





Pole Ojeda

Image © 2014 DigitalGlobe
© 2013 Google

REFERENCE LAYERS

- NFHL Data Available
- FIRM Panel Boundary
- LOMR Boundary

SPECIAL FLOOD HAZARD AREAS

- 1% Annual Chance Flood Hazard
Zone A, AE, A99, A0, AH, AR, X, VE
- Regulatory Floodway

OTHER AREAS OF FLOOD HAZARD

- 0.2% Annual Chance Flood Hazard
Zone X
- Future Conditions 1% Annual
Chance Flood Hazard Zone X
- Area with Reduced Flood Risk
due to Levee Zone X
- Areas Outside the 0.2% Annual
Chance Floodplain Zone X
- Areas of Undetermined Flood
Hazard Zone D

CROSS SECTIONS & BFES

- 18.2
17.5 Cross Sections with 1% Annual
Chance Water Surface Elevation
- Coastal Transect
- Coastal Transect Baseline
- Profile Baseline
- Base Flood Elevation

SUPPORTING INFORMATION

- Jurisdictional Boundary



Zonas Inundables



Pole Ojea

Zonas Inundables



Bajura

Zonas Inundables



Centro Urbano de Cabo Rojo

Zonas Inundables



Joyuda

Zonas Inundables



Puerto Real

Vulnerabilidad a Deslizamientos por Terremotos

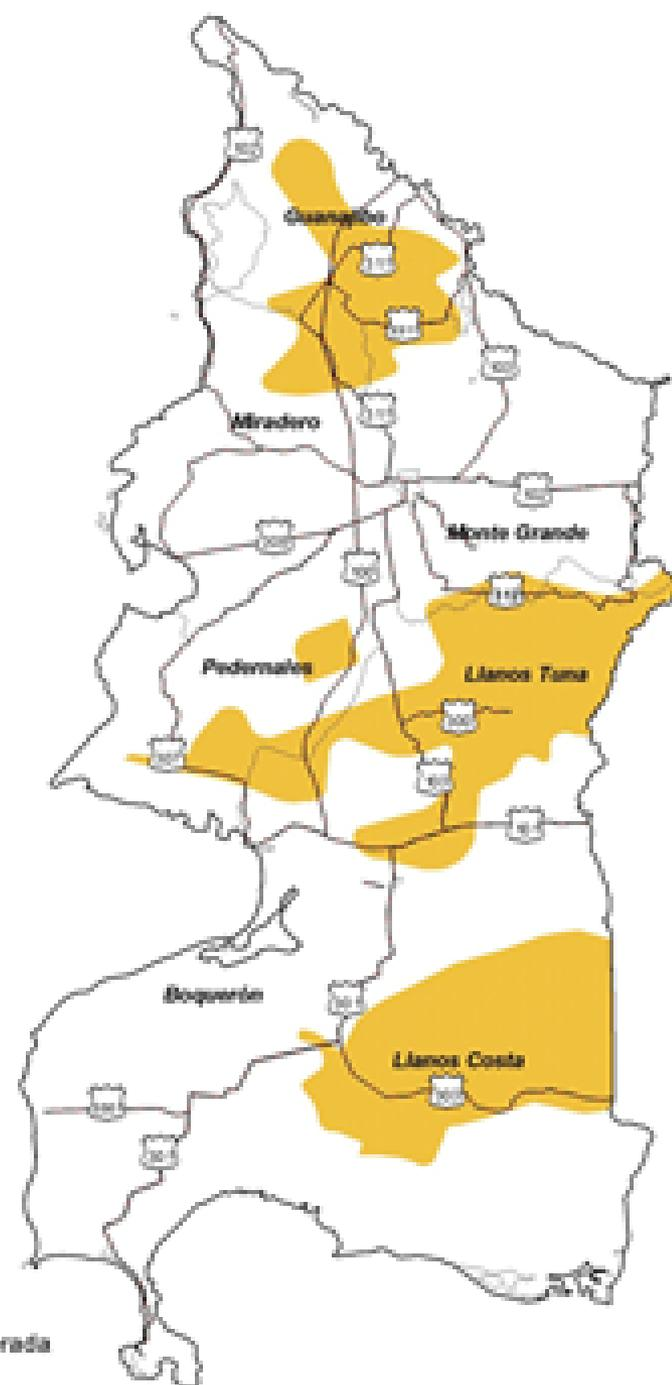
LEYENDA:

↘ Vías Estatales

□ Límite de Barrios

Zonas Propensas:

■ Área de propensión moderada

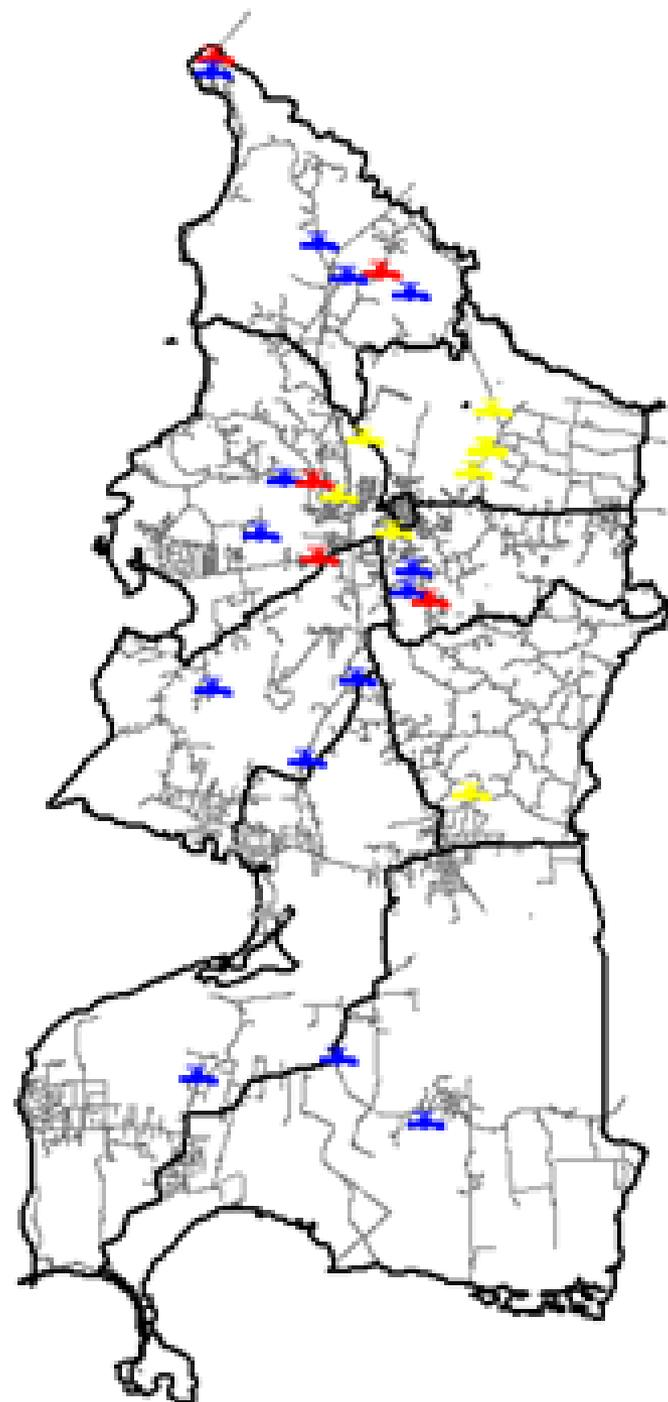


Facilidades Críticas

*Acueductos y
Alcantarillados*

Facilidades críticas agua

-  Bomba
-  Planta
-  Pozo
-  Tanque



Facilidades Críticas

Gubernamentales y Seguridad

Facilidades críticas



Casa Alcaldía



Manejo Emergencia



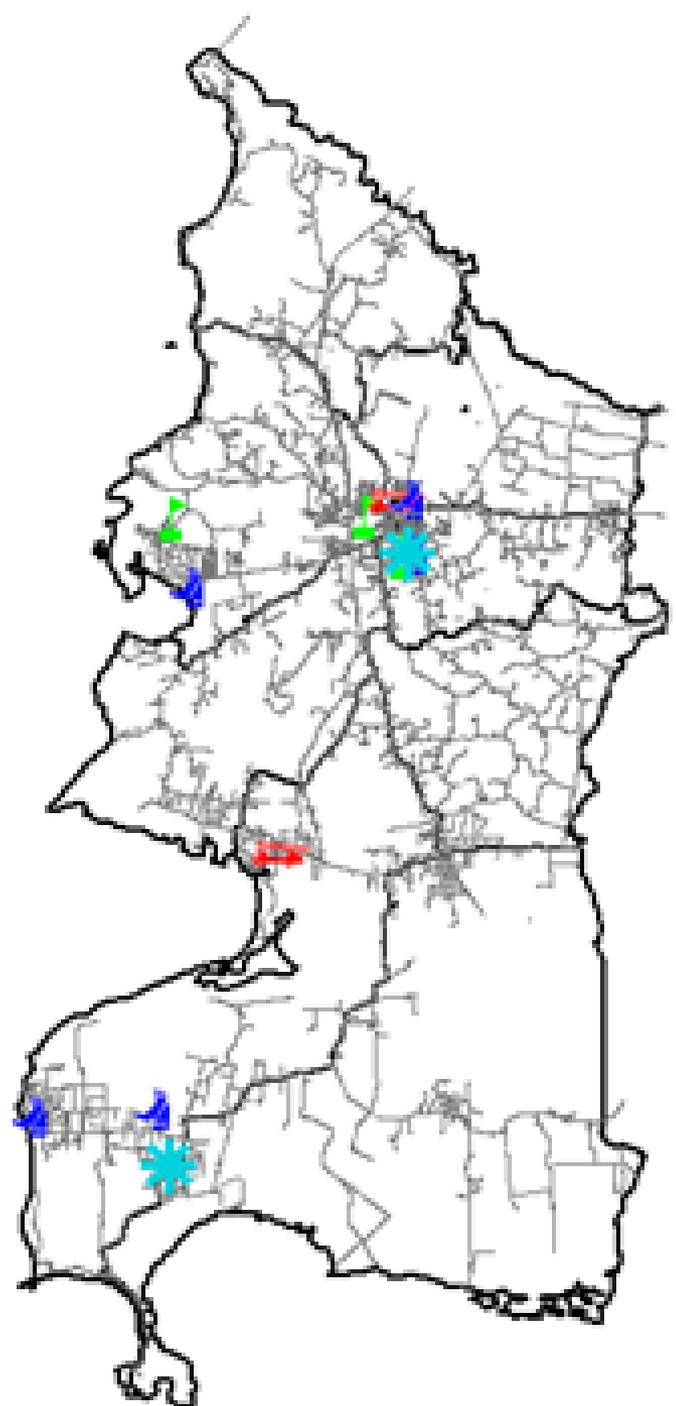
Parque de Bombas



Policía



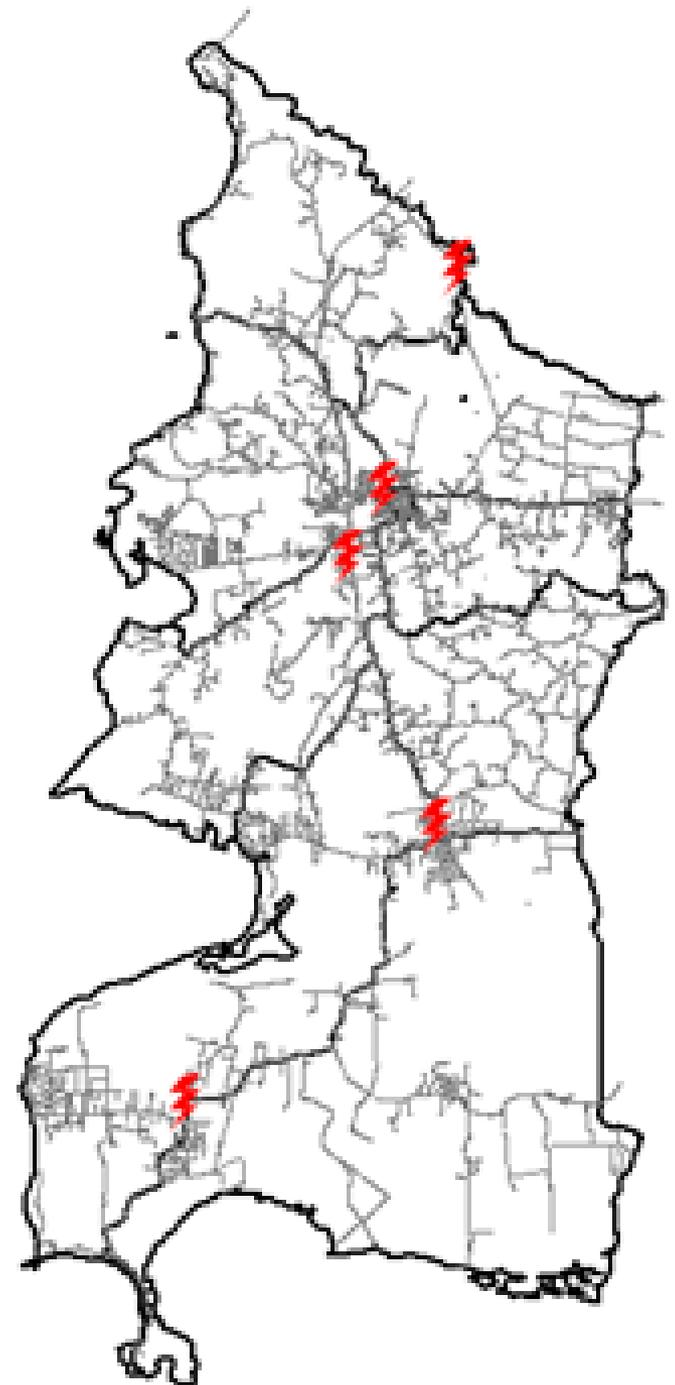
Refugio



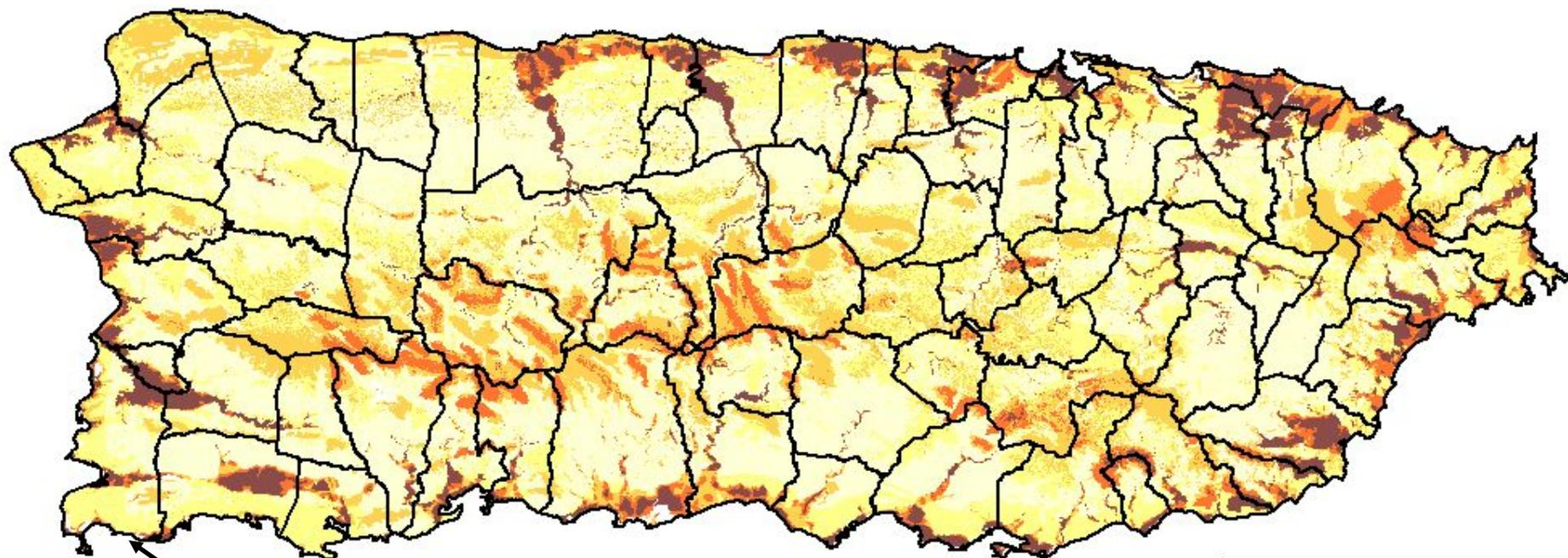
Facilidades Críticas

Subestaciones Eléctricas

Facilidades críticas luz



INTEGRATED HAZARD ASSESSMENT FOR THE ISLAND OF PUERTO RICO



Cabo Rojo

Hazard Level

- Very High
- High
- Moderate
- Low
- Very Low
- No Data

10 0 10 Kilometers